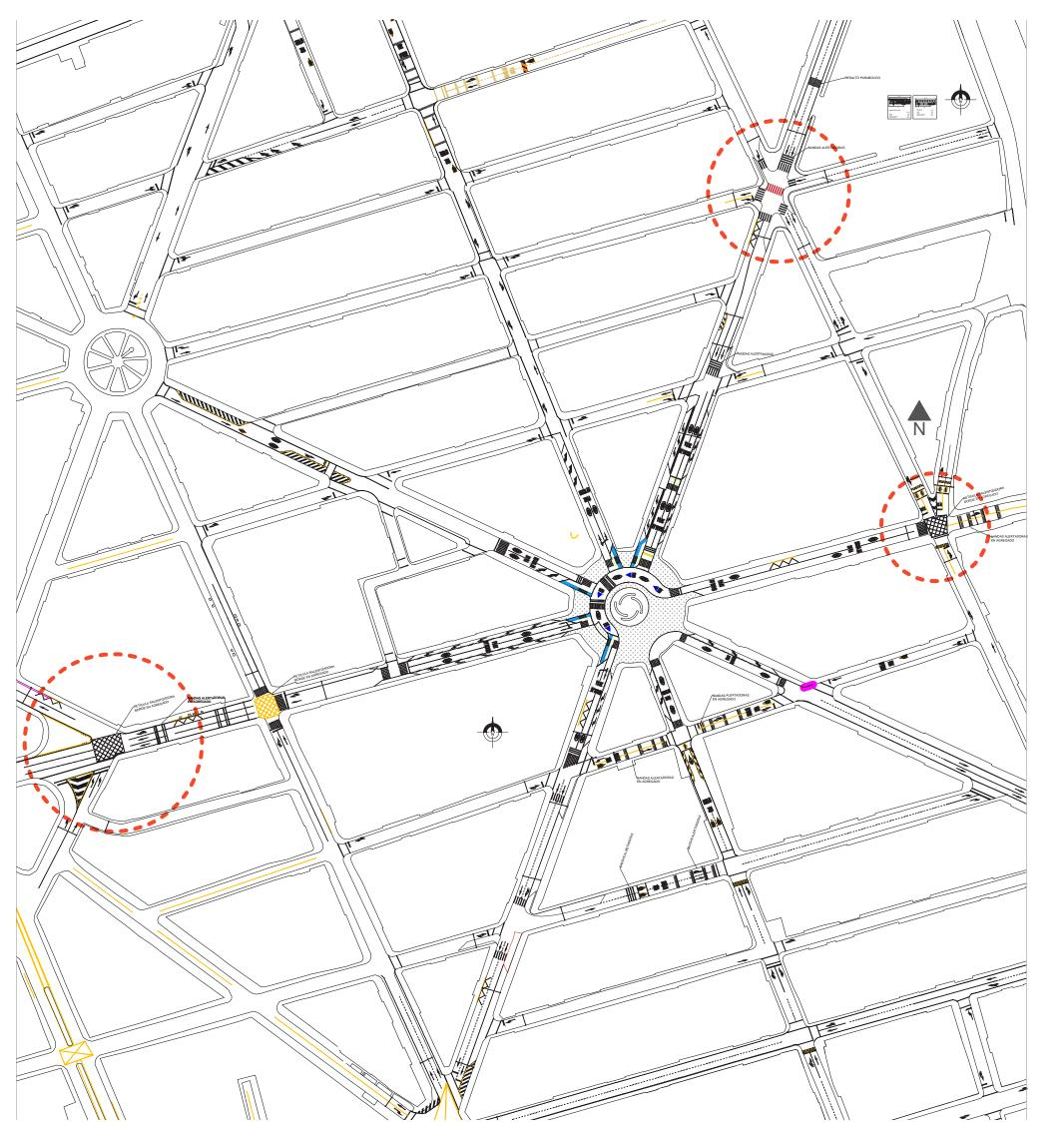
BOGOTÁ

PLAZOLETA BARRIO EL INGLÉS

GENERAL FRAMEWORK

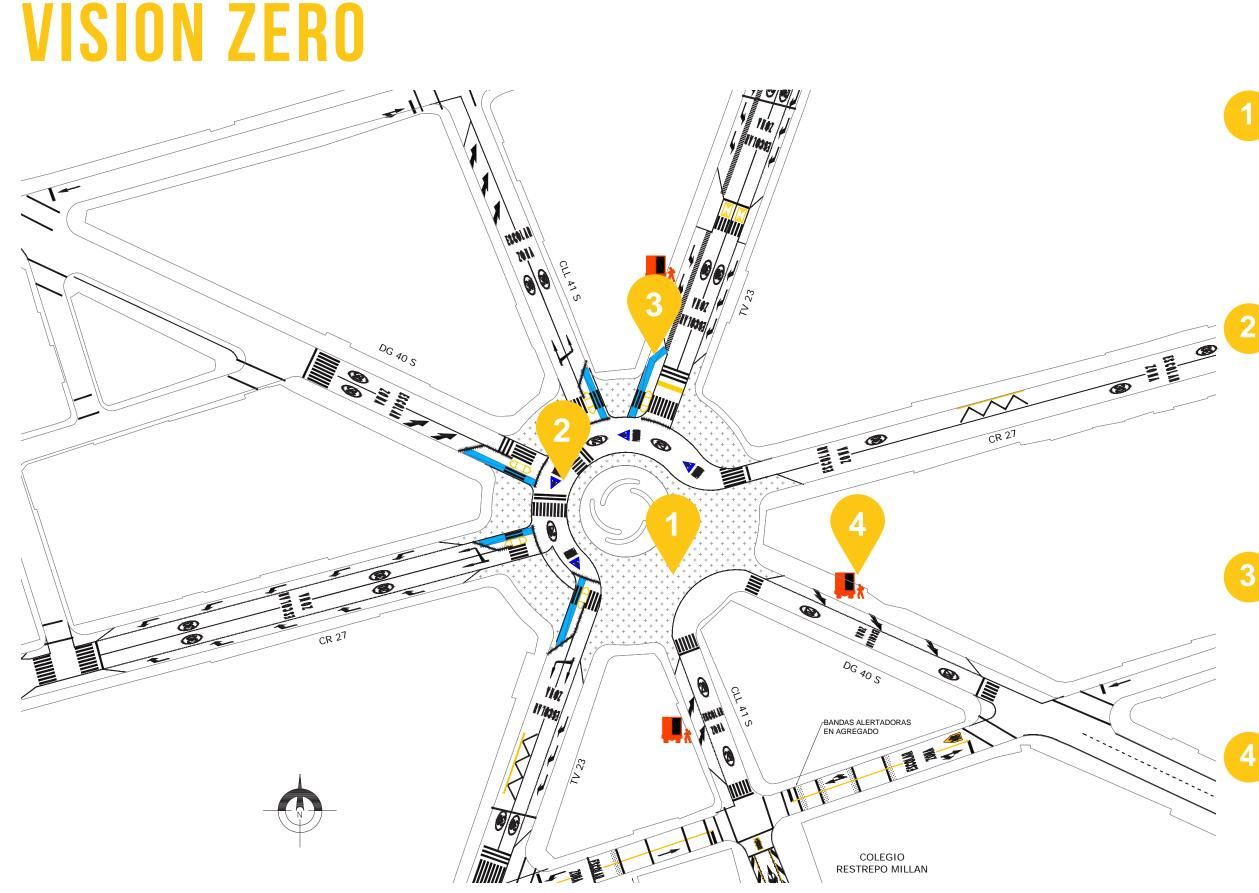
Located in the residential neighborhood in the south of Bogotá (El Inglés), this project aims to improve the life quality of the residents of this neighborhood throughout several road safety interventions. These include the recovery of public space for the exclusive use of pedestrians, and the implementation of traffic calming measures such as curb extensions, speed calmers and traffic islands. These measures look forward to give the street back to the inhabitants of this neighborhood, where today there are numerous mobility problems, including the invasion of public space by trucks, speeding, heavy vehicles conflicts, among other road safety issues.



On a daily basis the roundabout is a gathering point for children on their way to a nearby school, elder people visiting the local cafeterias and residents buying their groceries in the differents stores located there, making it an important pedestrian activity point in the neighborhood.

FATALITIES OVER THE LAST 8 YEARS:

10 Deaths- 4 pedestrians123 Injuries- 34 pedestrians





-Reclaimed public space over the roadway, which improve road safety by also generating pedestrian activi-

ties in the public space.

PACIFIED CAR LANE

-Narrower lane -Bike priority -Safe pedestrian crossings: Max. Pedestrian Crossing Distance Before: 32m - After: 8.5m -Traffic Islands

BIKE INCORPORATION LANE

-Segregated bike lane to secure cyclists entering the round about.

LOADING ZONES

-Specific loading zones located outside the round about to avoid traffic concentration.

NACTO designing / TORONTO cities 2019/

PLAZOLETA BARRIO EL INGLÉS

COMMUNITY OUTREACH








1. Request 2. Workshops 3. Meetings 4. PILOT

COMMUNITY - PARTICIPATORY PROJECT











BEFORE




OUTCOME


RECLAIMED PUBLIC SPACE:





AFTER







52%

NACTO designing / TORONTO cities 2019/